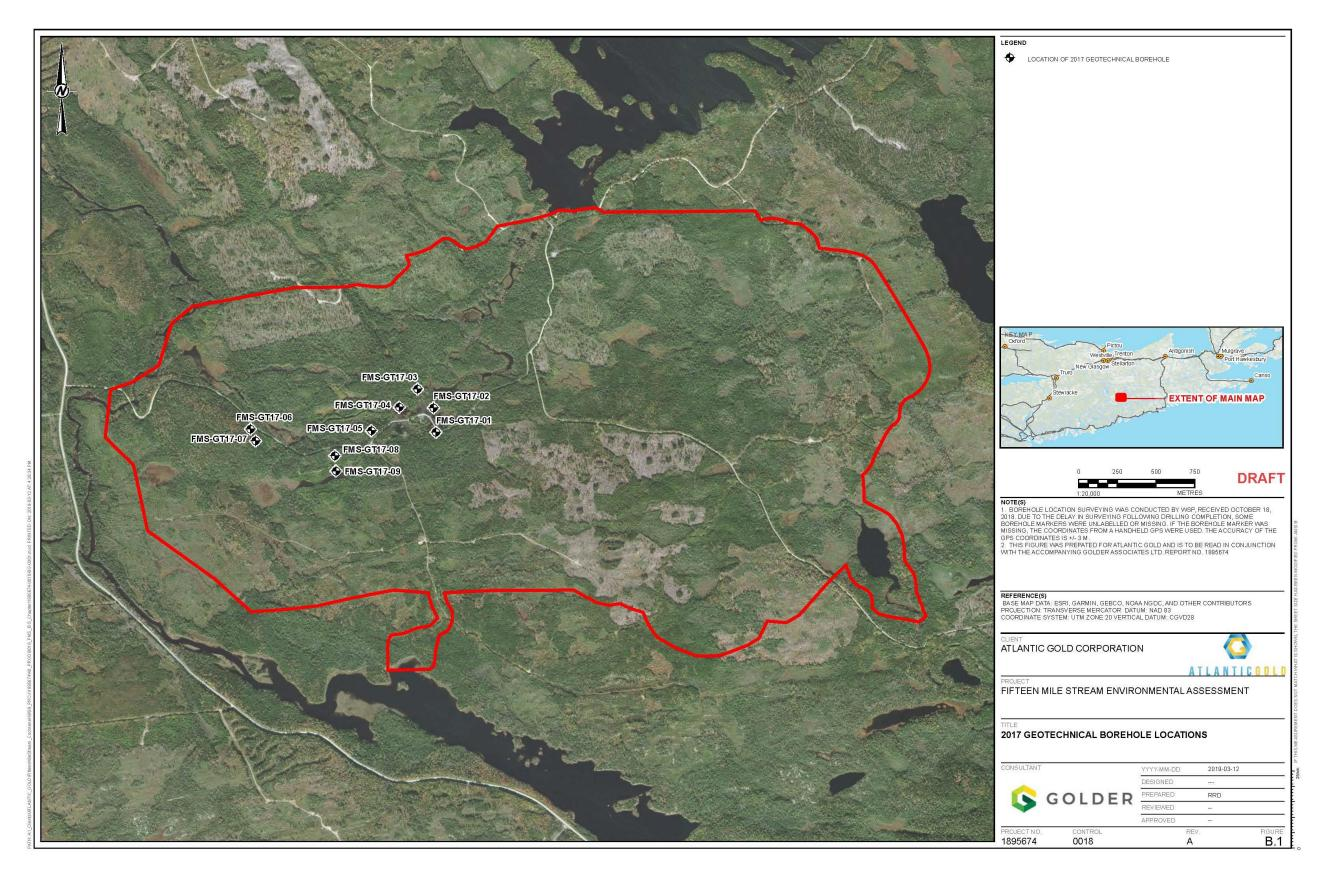


Appendix B.8

Final – 2017 Geotechnical Hydraulic Conductivity Data, Golder Associates

B.9 2017 GEOTECHNICAL HYDRAULIC CONDUCTIVITY DATA SUMMARY

- Figure B.1 2017 Geotechnical Borehole Locations
- Figure B.2 Coordinate Definition
- Figure B.3 Hydraulic Conductivity Testing Results at Fifteen Mile Stream Plan View
- Figure B.4 Hydraulic Conductivity Testing Results at Fifteen Mile Steam Geological Interpretation
- Figures B.5 to B.10 Cross-section for each borehole



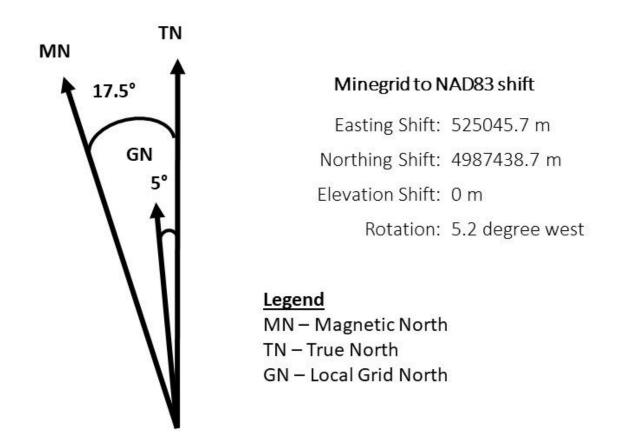


Figure B.2: Coordinates Definition at Fifteen Mile Stream

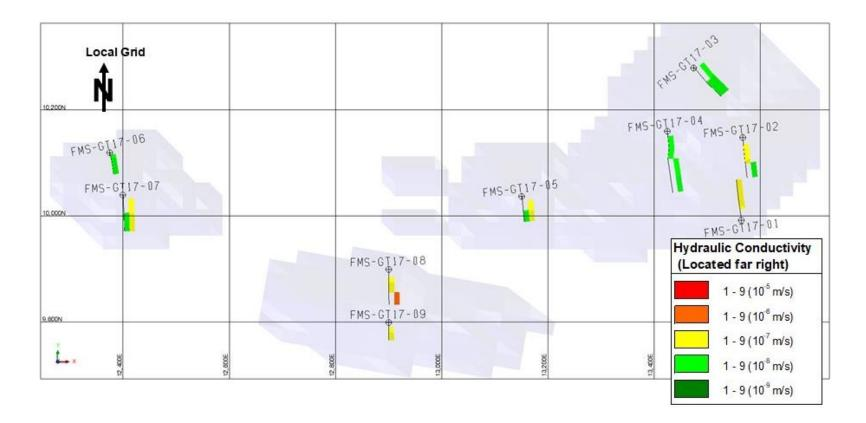


Figure B.3: Hydraulic Conductivity at Fifteen Mile Stream

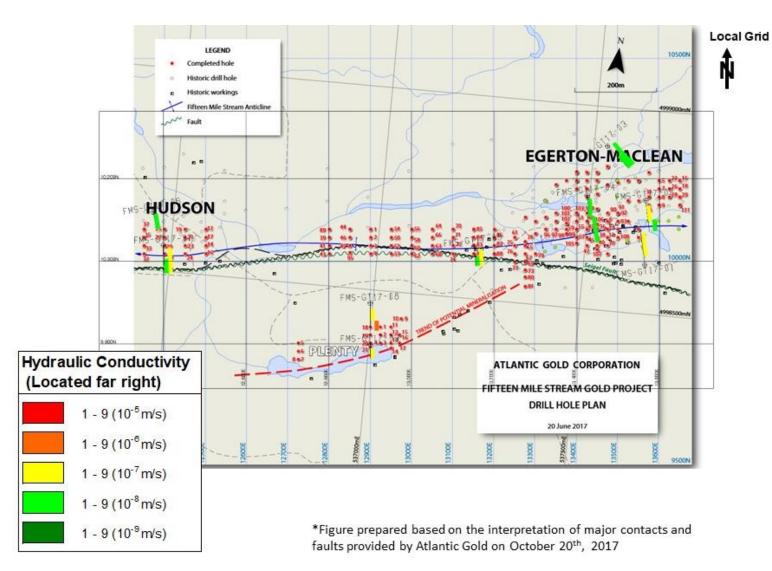


Figure B.4: Hydraulic Conductivity Testing at Fifteen Mile Stream – Geological Interpretation

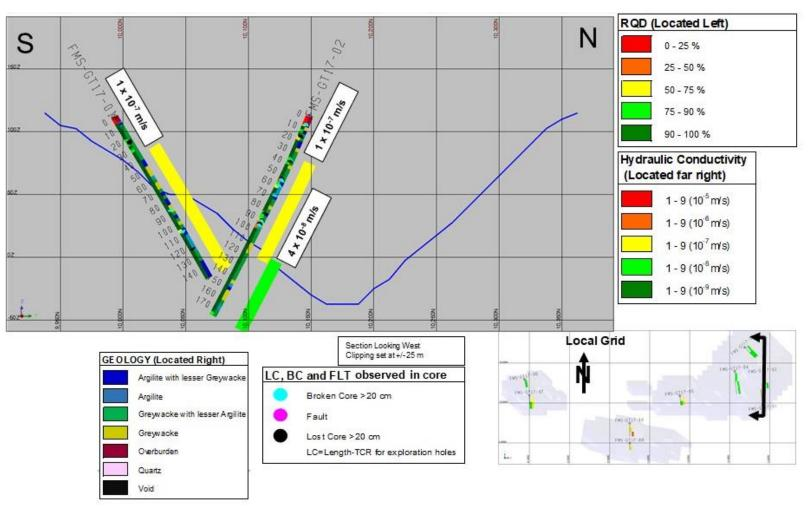


Figure B.5: Cross-section – FMS-GT17-01 and FMS-GT17-02

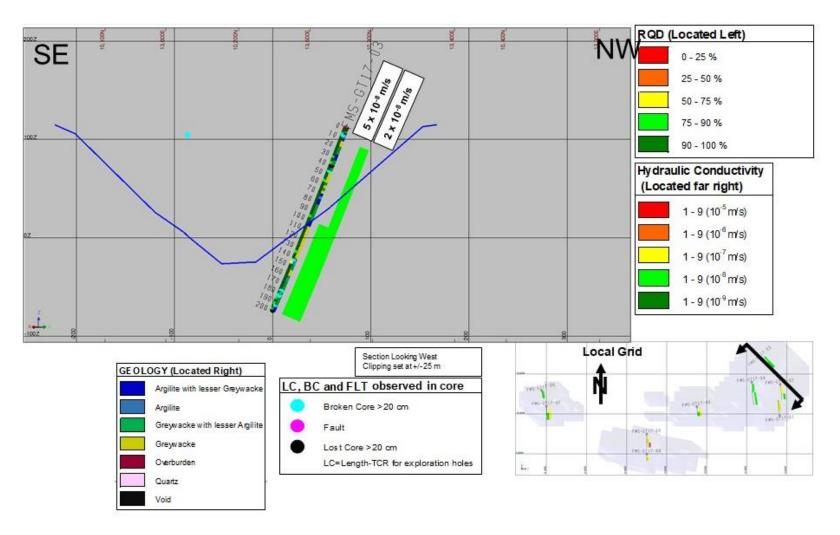


Figure B.6: Cross-section – FMS-GT17-03



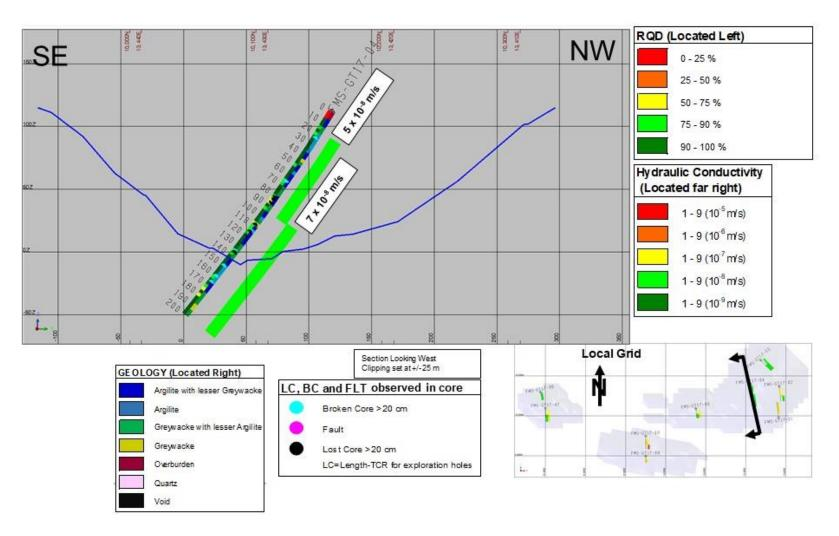


Figure B.7: Cross-section – FMS-GT17-04

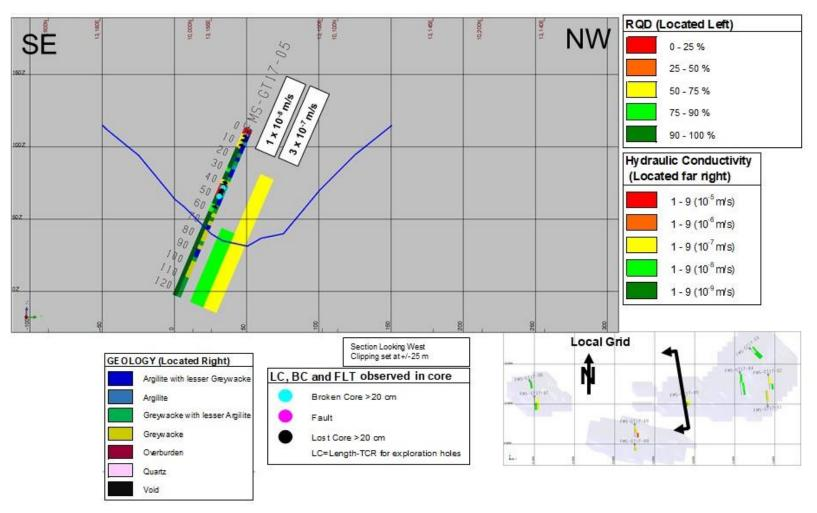


Figure B.8: Cross-section – FMS-GT17-05



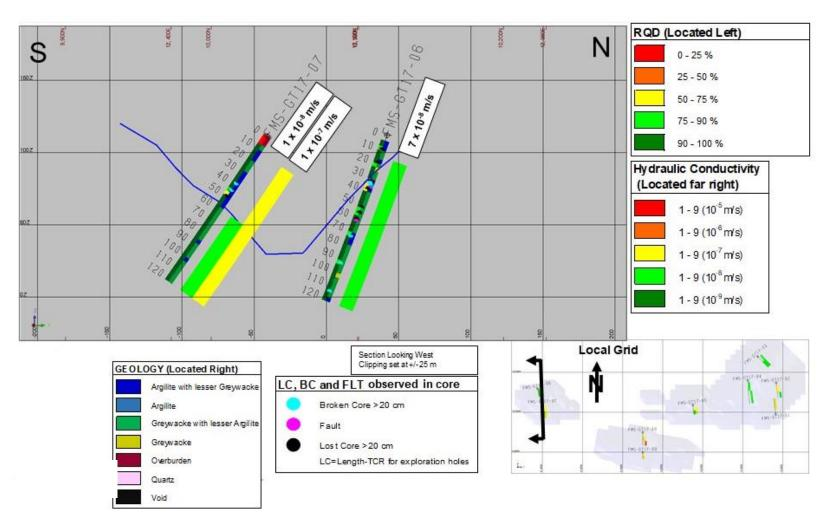


Figure B.9: Cross-section – FMS-GT17-06 and FMS-GT17-07

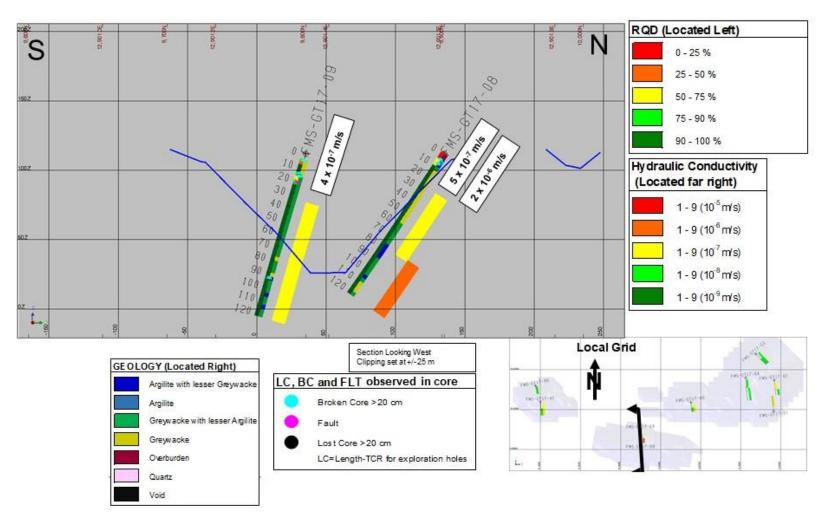


Figure B.10: Cross-section – FMS-GT17-08 and FMS-GT17-09